MC OneMan Update

Geographic Information Coordinating Council
13 May 2015





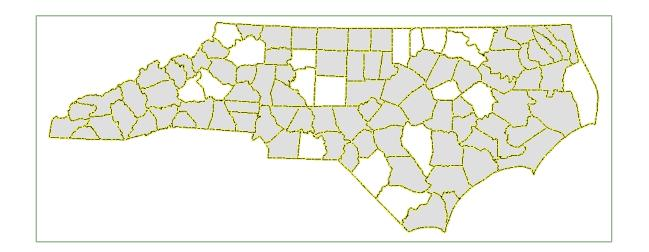
- 1. Federal Lands
- 2. Managed Areas
- 3. Natural Heritage Element Occurrences
- 4. Natural Heritage Program Natural Areas
- 5. Shellfish Growing Areas Classifications
- 6. NC 2014 Orthoimagery Seam Lines with Photo Exposure Dates

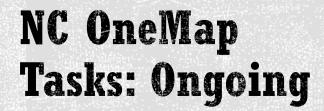
Download and Web Service Updates and Additions

Since last GICC meeting



Parcel Transformer Parcels from Counties NC OneMap WMS, WFS; REST, SOAP, Download

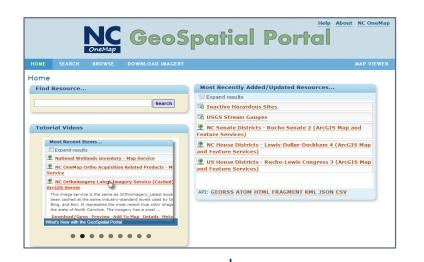




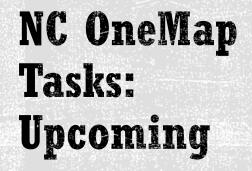
- EPA Parcels to NC OneMap
- Currently 81 counties available for download and as web services







Communicate
Trustworthy
Intuitive ROI Useable
Accessible Authoritative
Engagement Easy
Timely



 Redesign/integration of NC OneMap and Geoportal



- Update desktop GIS or web app connections to use <u>services.nconemap.gov.</u>
- Update other links and bookmarks to data.nconemap.gov and www.nconemap.gov.

NC OneMap Preferred URL Change

From .com, .org, and .net to .gov.



Questions?/Comments!

