



STATEWIDE ORTHOIMAGERY PROGRAM

COASTAL 2016 EASTERN PIEDMONT 2017 NORTHERN PIEDMONT AND MOUNTAINS 2018

Geographic Information Coordinating Council February 9, 2017



Coastal 2016

Distribution Meetings

29 911 PSAPs

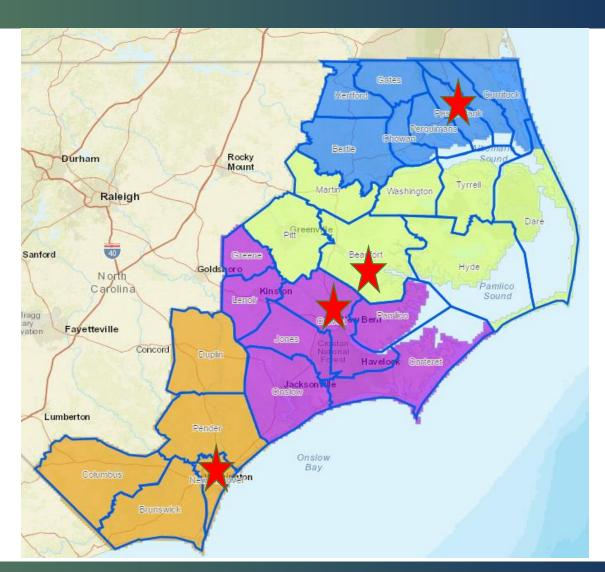
27 Counties

SA1 – Elizabeth City January 18

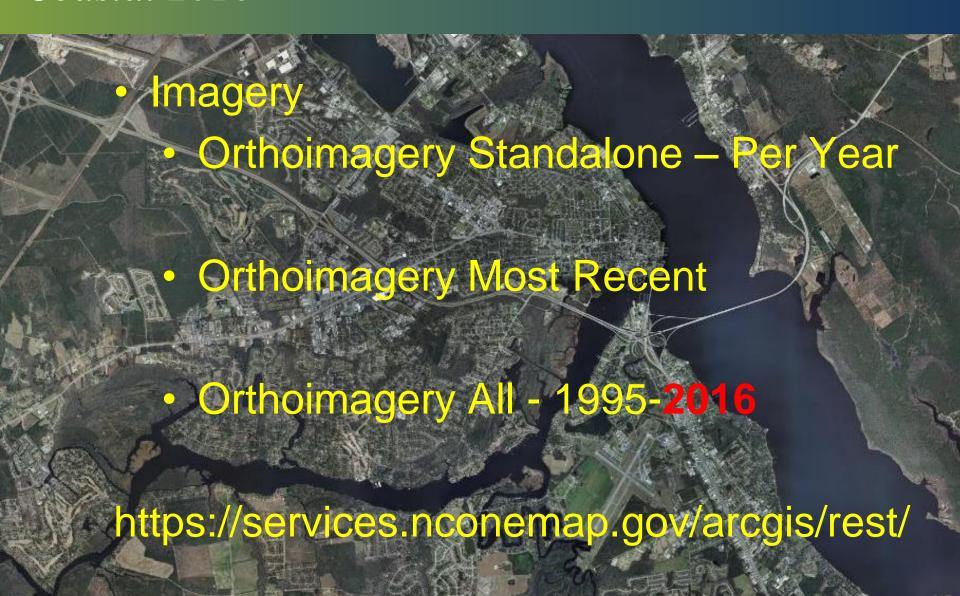
SA2 – Washington January 19

SA3 – New Bern January 23

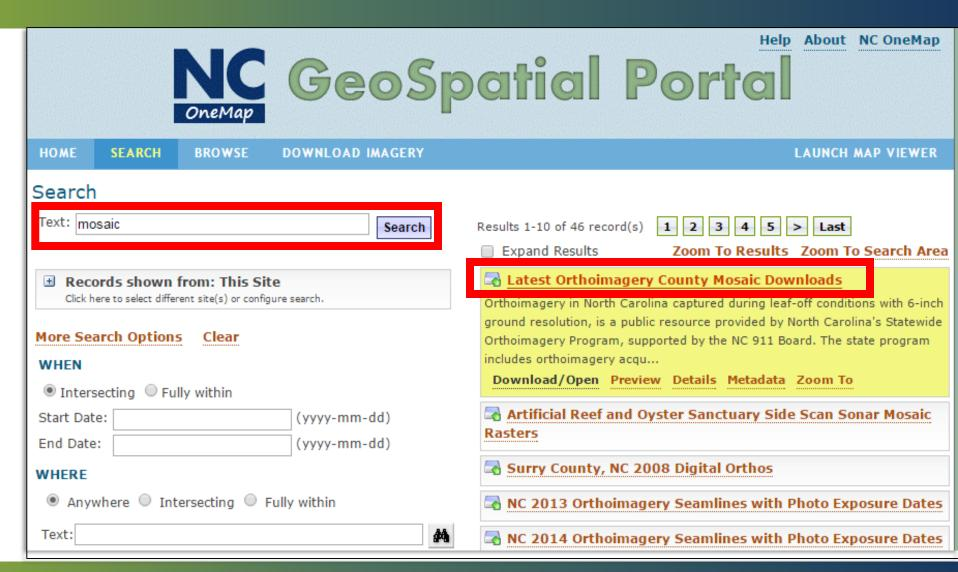
SA4 – Wilmington January 24

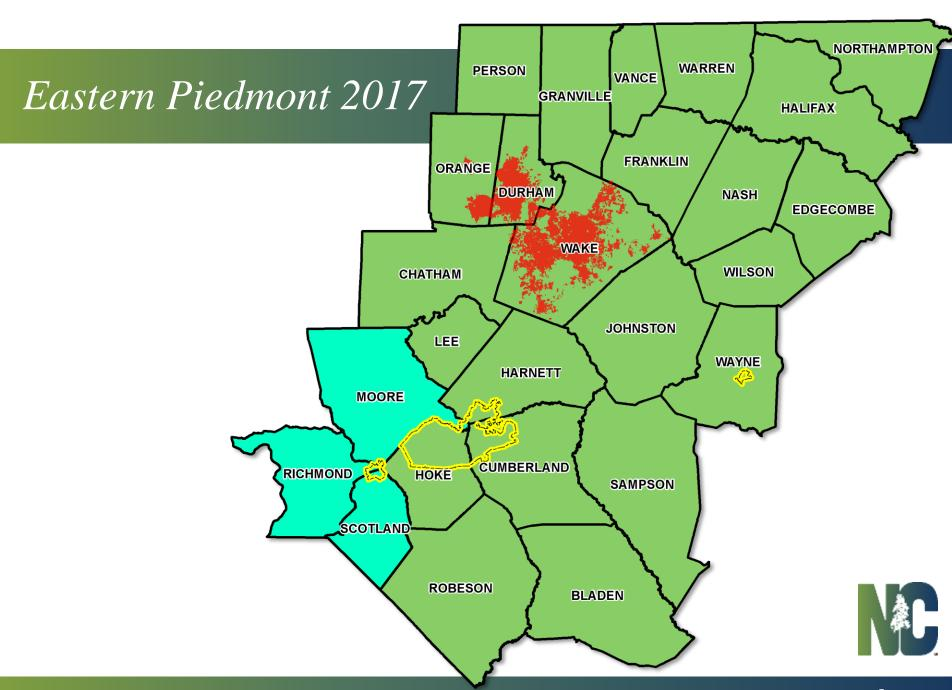


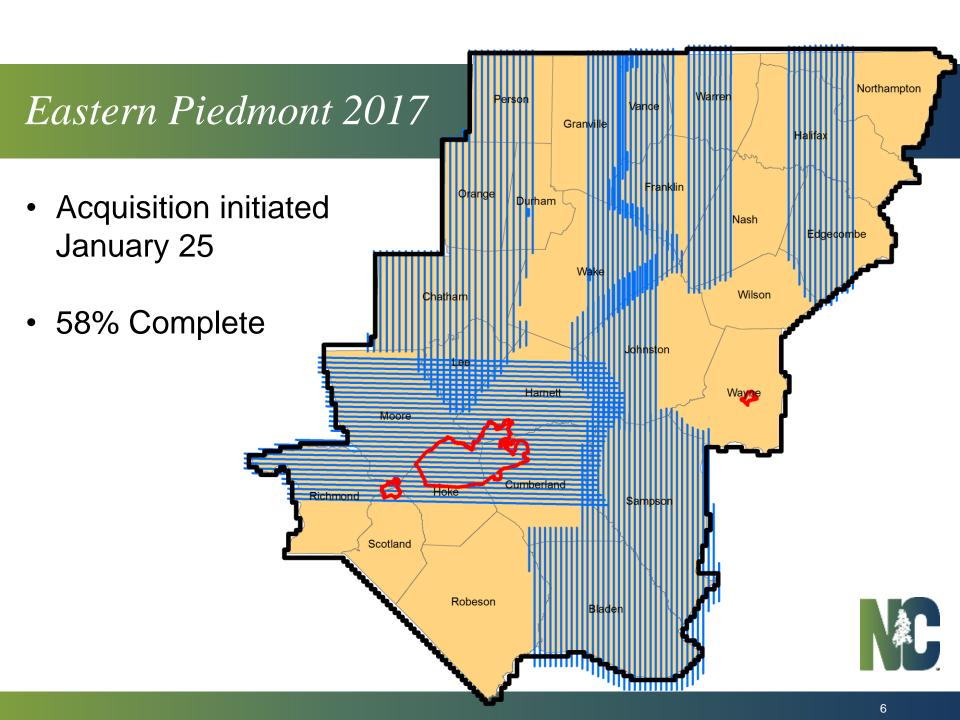
Coastal 2016



Coastal 2016







Northern Piedmont and Mountains 2018

- Proposal due March 15
- Early notice for local government opportunity e.g. higher resolution, planimetrics, CIR, etc.



Questions?

Tim Johnson CGIA Director 919.754.6588 tim.johnson@nc.gov

Darrin Smith
Technical Project Manager
919.754.6589
darrin.smith@nc.gov

www.ncgicc.org www.nconemap.gov

