GIS In Elections, NCSBE

BALU CHEPURI ADVANCED DATA ANALYST





Task: Correct Ballot to the Voter

Most Important Task: Getting the right ballot to the Voter

- I. Audits, Data and Tools
- II. CBOE Partners
- III. State Partners



- Jurisdiction Audits Weekly and On Demand
- Address points, Jurisdiction layers, Census layers
- Geo Point Interactive Map



- 1. Voter Registration Data is based on Street Ranges.
- 2. GIS Overlays
- 3. Audit Results- KMZ, SHP are copied to secure FTP and published as WFS service for Geo Pt Map.
- 4. Any un-mapped address "Non-Plotted' addresses mapped in Geo Pt Map.



I. GIS On Demand Audit

- Local Jurisdictions Municipalities, Wards, School board, County Commissioners, Fire, Water, Sewer districts etc.
- 2. County user will upload shp file to portal.
- 3. Email with FTP-link of results is sent to the user.



- 1. This application is used to correct location of address points flagged by SBE GIS Precinct Audit.
- 2. An address point is flagged because of either of two issues below:
 - Address point is incorrectly mapped or
 - Address point is at correct location but has been assigned to an incorrect jurisdiction.
- 3. Map Non-plotted Address points.



I. GIS Software

Open Source

QGIS

PostGIS, Geoserver

PostgreSQL

OpenLayers

Python, OGR (GDAL)




II. CBOE

- 1. Team of 101 100 counties and NCSBE
- 2. SST Security and Support Technicians. A team of 8 working with 12-15 counties each.
- 3. SST work with counties on many things including GIS audits and Tools.



III. STATE PARTNERS

- 1. Our precincts layer is hosted on NC One Map.
- 2. CGIA Address Points, Geocoding Service.
- 3. NC Geodetic Survey Surveyed County Boundary



REDISTRICTING - A COUNTY PERSPECTIVE

(GRANVILLE COUNTY)

February 23, 2022



Tonya C. Burnette
Elections Director
Granville County
919-693-2515
Tonya. Burnette@granvillecounty.org

CREATE A CLONE IN GEOCODE

Geocode Editor (Granville)

File Reports Admin Window Help

Ⅲ Geocode Tables

Existing Geocode Clones

	Clone Name	Description	Туре	Mass Change	Activation Date	Operator	Creation A
•	REAVIS ROAD	EXTEND EVEN RANGES	BACKUP	NO	2/1/2022 9:25:47 AM	tburnette@ncsbe-ap	2/1/2022 9:
	REAVIS ROAD	EXTEND RANGES	BACKUP	NO	2/1/2022 9:02:10 AM	tburnette@ncsbe-ap	2/1/2022 8:-
	PRECINCT UPDATES	MEETING 01/27/22	BACKUP	NO	1/28/2022 4:33:26 Ph	tburnette@ncsbe-ap	1/28/2022 1
	HOUSE UPDATES	MEETING ON 01/27/22	BACKUP	NO	1/28/2022 11:00:52 /	nvelazquez@ncsbe-	1/28/2022 5
	OUT OF COUNTY STAT	MEETING 01/27/2022	BACKUP	NO	1/28/2022 9:24:39 Ah	nvelazquez@ncsbe-	1/28/2022 5
	DUTCHESS TO DUCHE	CHANGE NAME OF STREET	BACKUP	NO	1/27/2022 3:45:49 Pt	tburnette@ncsbe-ap	1/27/2022 3
	SASSAFRAS LANE	EXTEND RANGE	BACKUP	NO	1/26/2022 9:45:11 Ah	tburnette@ncsbe-ap	1/26/2022 5
	CORRECTIONS 1/19/2:	OVERVIEW COURT PINE TREE HOLLOW POC	BACKUP	NO	1/19/2022 5:05:09 Pt	tburnette@ncsbe-ap	1/19/2022 4
	WILTON AVENUE	ROAD CHANGES	BACKUP	NO	1/14/2022 10:31:53 /	ccrowder@ncsbe-ap	1/14/2022 5
	STONEWALLS WAY TO	ROAD CHANGES	BACKUP	NO	1/13/2022 4:24:03 Pt	ccrowder@ncsbe-ap	1/13/2022 2
	ORPHAN CORRECTION	ORPHANS AND ROAD CHANGES	BACKUP	NO	1/13/2022 1:23:10 Pt	tburnette@ncsbe-ap	1/11/2022 1
	CORRECTIONS	CORRECTIONS COC SCH LAKE DEVIN RD TO	BACKUP	NO	1/6/2022 4:31:00 PM	tburnette@ncsbe-ap	12/30/2021
	US HWY 15 N TO ZEBE	COC SCH	BACKUP	NO	12/22/2021 9:34:02 /	ccrowder@ncsbe-ap	12/21/2021
	SHADY BROOK DR TO	COC SCH	BACKUP	NO	12/21/2021 12:35:04	ccrowder@ncsbe-ap	12/20/2021
	RANGE RD TO SHADO'	COC SCH	BACKUP	NO	12/20/2021 4:44:44 F	ccrowder@ncsbe-ap	12/20/2021
	OLD ROXBORO RD TO	COC SCH	BACKUP	NO	12/17/2021 1:24:14 F	nvelazquez@ncsbe-	12/16/2021 📦
411		000 0011	0.0000	1.10	*********	. ~ .	40 40 10004

 Open
 Delete
 New

 Update Geocode
 Check Update Status

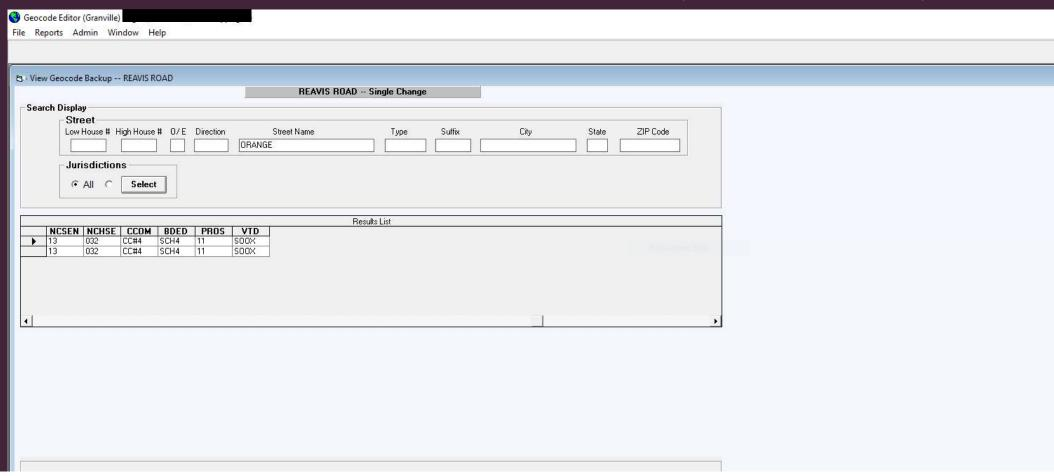
 Print Street Changes
 Print Yoter Changes

 Close

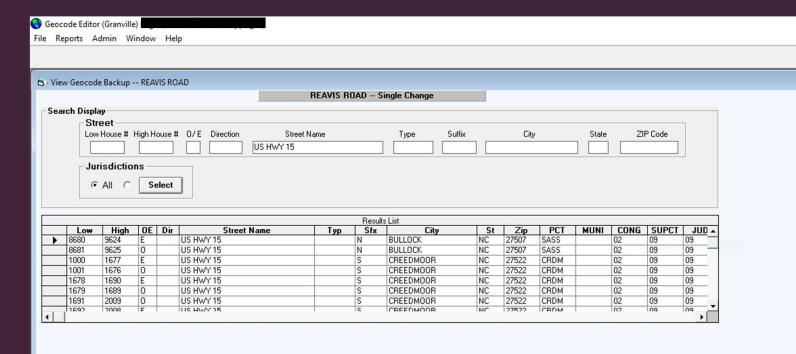
GEOCODE SEARCH - ORANGE STREET

						REAVIS R	OAD Singl	e Change								
rch Displa	эу —															
	eet															1
Low	House # 1	High H	ouse #	0/E Direction	n Sti	reet Name		Туре	Suffix		City		State	ZI	IP Code	
					ORANGE											
Jur	isdiction	ns —														
	All C		elect]												
			elect				Results Lis	t								
Low	All C	Se	Dir		eet Name	Тур	Results Lis	City		St	Zip	PCT	MUNI	CONG		
•	All C	Se	Dir	Stre ORANGE ORANGE	eet Name	Typ ST ST	Sfx O>			St NC NC	Zip 27565 27565	PCT S00X S00X	MUNI 0X 0X	CONG 02 02	SUPCT 09 09	J 09
•	All C	Se	. 79	Stre	eet Name	Tvn				St	Zin	PCT	MUNI	CON	- -	G SUPCT

GEOCODE - ORANGE STREET (CONTINUED)



GEOCODE SEARCH – US HIGHWAY 15





₽ 1 d. 1 1 0









						Geo	code Se	arch Re	Suits						
STREET NAME	BEGIN	SD	CITY	ST	PCT	MUNI	CONG	SUPCT	JUD	NCSEN	NCHSE	CCOM	BDED	PROS	VTD
	END		ZIP												
US HWY 15 N	8680	E	BULLOCK	NC	SASS		02	09	09	13	032	CC#2	SCH2	11	SASS
	9624		27507												
US HWY 15 N	8681	0	BULLOCK	NC	SASS		02	09	09	13	032	CC#2	SCH2	11	SASS
	9625		27507												
US HWY 15 S	1000	E	CREEDMOOR	NC	CRDM		02	09	09	13	032	CC#7	SCH7	11	CRDM
	1677		27522												
US HWY 15 S		0	CREEDMOOR	NC	CRDM		02	09	09	13	032	CC#7	SCH7	11	CRDM
	1676		27522												
US HWY 15 S	1678	E	CREEDMOOR		CRDM		02	09	09	13	032	CC#7	SCH7	11	CRDM
	1690		27522												
US HWY 15 S	1679	0	CREEDMOOR	NC	CRDM		02	09	09	13	032	CC#7	SCH7	11	CRDM
	1689		27522												
US HWY 15 S	1691	0	CREEDMOOR	NC	CRDM		02	09	09	13	032	CC#7	SCH7	11	CRDM
	2009		27522												
US HWY 15 S	1692	E	CREEDMOOR		CRDM		02	09	09	13	032	CC#7	SCH7	11	CRDM
	2008		27522												
US HWY 15 S		Ε	CREEDMOOR	NC	CRDM		02	09	09	13	032	CC#5	SCH5	11	CRDM
	2050		27522												
US HWY 15 S	2011	0	CREEDMOOR	NC	CRDM		02	09	09	13	032	CC#5	SCH5	11	CRDM
	2049		27522												
US HWY 15 S		0	CREEDMOOR	NC	CRDM		02	09	09	13	032	CC#5	SCH5	11	CRDM
	2237		27522												
US HWY 15 S	2226	E	CREEDMOOR	NC	CRDM	CR	02	09	09	13	032	CC#5	SCH5	11	CRDM
	2236		27522												
US HWY 15 S		Е	CREEDMOOR	NC	CRDM		02	09	09	13	032	CC#5	SCH5	11	CRDM
	2238		27522												
US HWY 15 S		0	CREEDMOOR	NC	CRDM		02	09	09	13	032	CC#5	SCH5	11	CRDM
	2239		27522												
US HWY 15 S	2240	E	CREEDMOOR	NC	CRDM	CR	02	09	09	13	032	CC#5	SCH5	11	CRDM
	2244		27522												
US HWY 15 S	2241	0	CREEDMOOR	NC	CRDM		02	09	09	13	032	CC#5	SCH5	11	CRDM
	2245		27522												
US HWY 15 S		E	CREEDMOOR	NC	CRDM		02	09	09	13	032	CC#5	SCH5	11	CRDM

GRANVILLE COUNTY BOARD OF ELECTIONS

US HWY 15 N - US HWY 15 S

2247 O

2256 E

CREEDMOOR

CREEDMOOR

27522

NC CRDM

NC CRDM

E-L 18 2022 1.48DM

US HWY 15 S

US HWY 15 S

GanEdit Caarsh mt

09

02

02

2254 27522

13

032

032

CC#5

CC#5

SCH5

SCH5 11

CRDM

Search tools

^



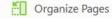

























Get e-signatures fast

Send PDFs for signing. Recipients sign online without Acrobat.





This was a lot of work. It took us from late November to early
February to complete and edit
based on weekly audits and
numerous additional audits.

STATE BOARD OF ELECTION AUDIT TOOLS

This is a team effort. The State Board of Elections works closely with the County Board of Elections, and county GIS staff.

- 1. Weekly audits are run and provided to counties. We forward this to our Addressing GIS Manager, Sandy Woody, each week.
- 2. GeoPts Map Tool. Sandy Woody will talk about this tool.
- 3. On Demand Audit Tool. Sean Pumphrey, Security & Support Technician, with the State Board of Elections, will talk about this tool.

These tools are easy to use and very helpful to ensure that our voter registration database districts and precincts are accurate.

GEOPT MAP

