



NC OneMap Update

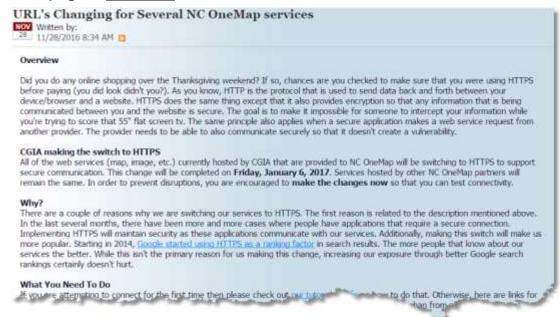
Statewide Mapping Advisory Committee 18 January 2017



Web Services and HTTPS



- Now available by using only HTTPS
 - Secure
 - Integrates easier with web apps running over HTTPS
- Replace URLs in desktop and web applications:
 - Old: http://services.nconemap.gov/arcgis...
 - New: https://services.nconemap.gov/secure...
- Read all about it:
 - http://bit.ly/2jKCwhp

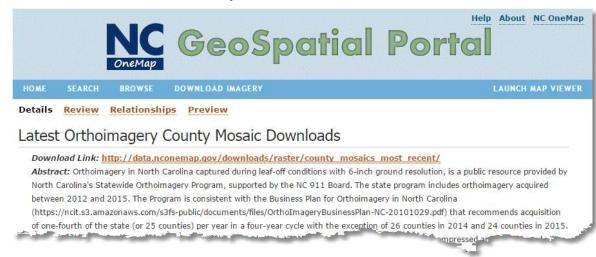






Recent upgrades introduced BUGS!

- ArcGIS Server 10.5
 - When using the Geoportal Download Imagery tab (or an API request from any NC OneMap image service) world files are not included in the download
 - Workaround:
 - Download MrSID county-based mosaics rather than individual tiles

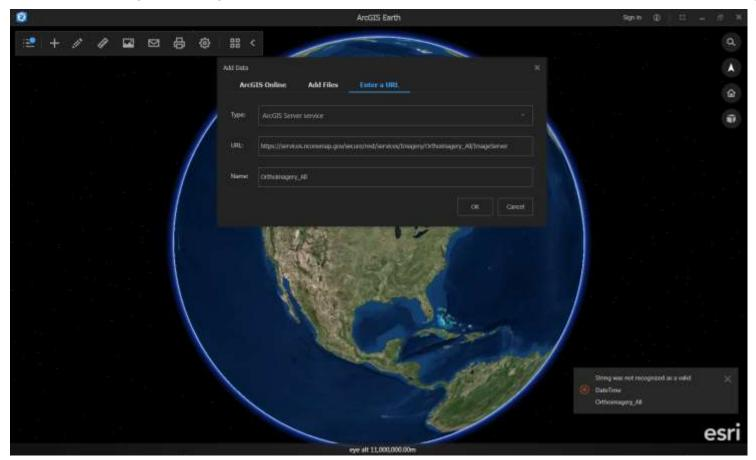


Use the image services





- ArcGIS Earth 1.3
 - Not able to ingest image services that contain a DATE field type. Ex.: Orthoimagery_All







Questions?/Comments!

