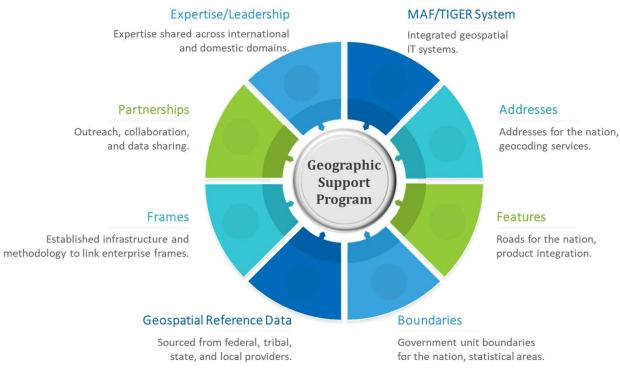


ADDRESS MAINTENANCE IN THE CENSUS BUREAU'S GEOGRAPHIC SUPPORT PROGRAM



CENSUS BUREAU GEOGRAPHIC SUPPORT PROGRAM OVERVIEW







THE MAF/TIGER SYSTEM TODAY

End



OVER 14 MILLION UNIQUE GEOGRAPHIC AREAS, INCLUDING LEGAL, ADMINISTRATIVE, AND STATISTICAL AREAS.

LEGAL BOUNDARIES FOR APPROXIMATELY 40,000 UNITS OF GOVERNMENT.

APPROXIMATELY 7 MILLION MILES OF ROADS.

ADDRESSES FOR MORE THAN 145.4 MILLION HOUSING UNITS.

STRUCTURE POINTS FOR APPROXIMATELY 94% OF THOSE HOUSING UNITS.

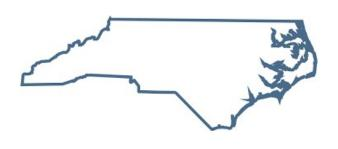


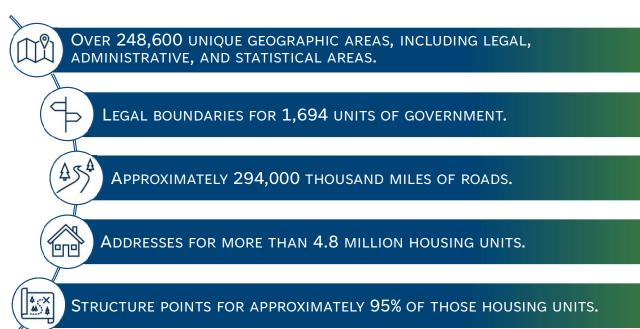


THE MAF/TIGER SYSTEM TODAY

GEOSPATIAL INFORMATION IN OUR MAF/TIGER SYSTEM FOR NORTH

CAROLINA INCLUDES...









ADDRESS MAINTENANCE LEADING UP TO 2020



From 2010-2020

9.3 million new addresses were added to the MAF from the DSF.

128.1 million DSF residential and deliverable addresses sent to the 2020 Census Enumeration Frame as housing units.

97.5 percent of those addresses were enumerated.





PARTNER FILE UPDATES

From 2013-2018

134.1 million addresses received from partners.

- 106.7 million addresses met minimum address criteria.
- 106.2 million, or 99.51 percent, matched to the MAF.
- 1.2 million addresses geocoded.



From 2015-2019

Clerical staff reviewed more than **13 million blocks** to identify blocks that required follow-up during In-Field Address Canvassing.

North All and a second and a se

65 percent of the nation's addresses were validated using only In-Office Address Canvassing methods.



DATA SCIENCE AND TECHNOLOGY IN THE GSP




Satellite imagery for the entire nation is now freely available and updated frequently.



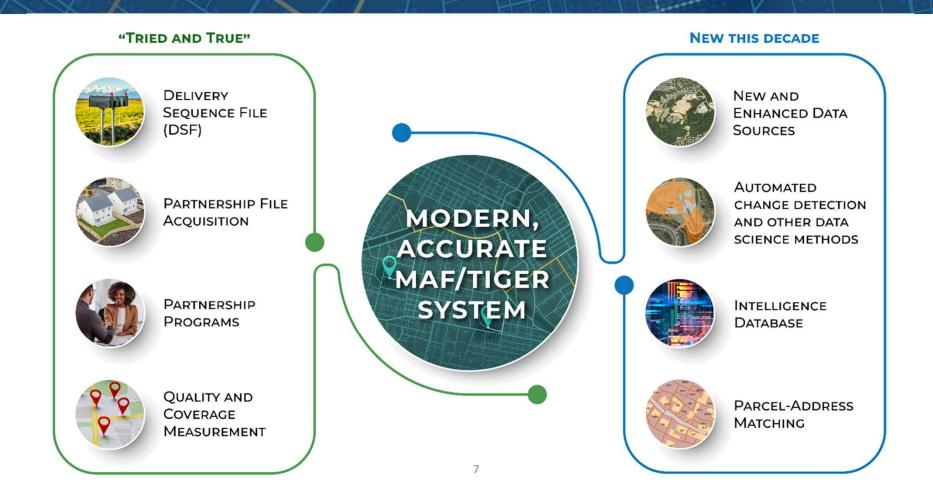
Improvements to national parcel datasets have opened access to a critical new address source.



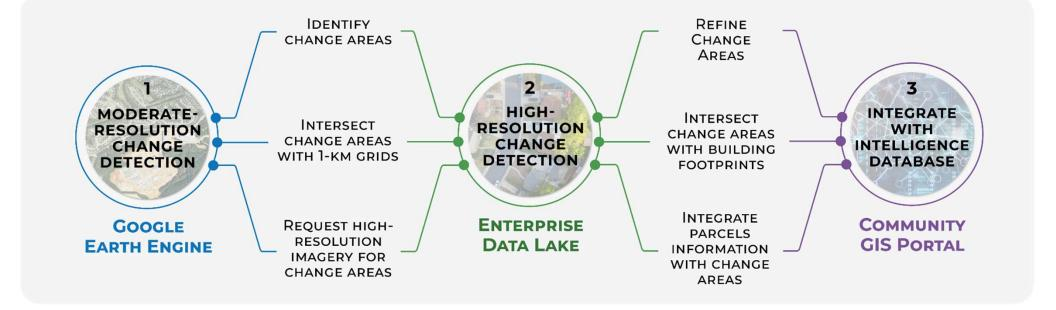
Applying Data Science methods such as machine learning to these datasets will allow the Geography Division to rely on automated solutions to improve and maintain the Master Address File.



STRATEGIES FOR MAINTAINING THE MAF/TIGER SYSTEM IN 2024 AND BEYOND



AUTOMATED CHANGE DETECTION







INTELLIGENCE DATABASE (ID)

	/ X	1 to		A Carrow	E. F. S.		The start		< .X		
Intelligence Database (ID) Web App						P Analytics and Change Detection Core (ACDC) Working Group - ACS23					🍡 🍫 🗒
+	GEC	OID 2020, MAFI	ID, Addri 🔍		Child P	D'	4-6-5	Layer	List		≈ ×
		0 🔊 🤅	3		-		IT A	Laye	ers		0.⇒
						38		• 🖂	ID Blocks		
		/				THE THE		• 🖂	Parcel Labels		
		1		Lenn					Change Detectio	on LULC	•••
	7	1	Relation						ACS23		
		PRIN	CE GEORGE'S		M	ARYLAN	D		BAS23		
									Change Detectio	on GEE	
	1		IMBIE	y Eim	P-Call	NEIDRES WAS			1		
			0.0000000000000000000000000000000000000		NAI			· I	ORNL Building F	ootprints	•••
	12		2403338007013		间包				Census Blocks 20	020	
	1			Hala .	CASE						
		No.		1				·	Mafunits		
	50 100 38.828 -76.836 Deg	grees	and we a	1.2/3	2.86	- C Les Comm	unity Maps Contr	ibutors, (🗼 🦳	Coverage Review	v Pts	
ID Blocks Coverage Review Pts											
	Options 🔻 🛛 Filte	er by map extent	Q Zoom to 🔀 C	lear selection C	Refresh						
0	GEOID2020 🔺	STATEFP	COUNTYFP	STCOU	CURSTATE	CURCOUNTY	CUR_STCOU	OIDTB	ACT	CF_MU_COUNT	MU_COUNT
2	24033800701300	24	033	24033	24	033	24033	21070100848080	C2	571	576 1
2	24033800701301	24	033	24033	24	033	24033	21070100847821	C3	1	1 :
2	24033800701301	24	033	24033	24	033	24033	21070100848312	C3	1	1 .
2	24033800701302	24	033	24033	24	033	24033	21070100847835	C3	8	8 .

6 features 0 selected

PARCEL MATCHING







ONGOING MAF/TIGER MAINTENANCE








ONGOING MAF/TIGER MAINTENANCE







FOCUS ON UNIQUE ADDRESS SITUATIONS











WHAT CAN NORTH CAROLINA DO NOW? REVIEW YOUR ADDRESS AND SPATIAL DATA INVENTORY

- Explore our <u>Current Address Count Listing Files</u> and <u>Current</u> <u>Census Address Count Listing Files Viewer and compare</u> your current address counts to ours.
- ✓ Compare your address counts with address counts from the <u>2020 Address Count Listing Files</u> and the <u>2020 Address</u> <u>Count Listing Files Viewer</u> to understand how well the Census Bureau is capturing change in your community since the 2020 Census.
- ✓ Use the <u>Census Geocoder</u> to identify the geocode for any address.



Welcome to the Geocoder!

Census geocoder provides interactive & programmatic (REST) access to users interested in matching addresses to geographic locations and entities containing those addresses. Please see the Services API link below for more information. Geocoding Services API <u>PDF | HTML</u>

CONNECT WITH US f y in 💩 💿

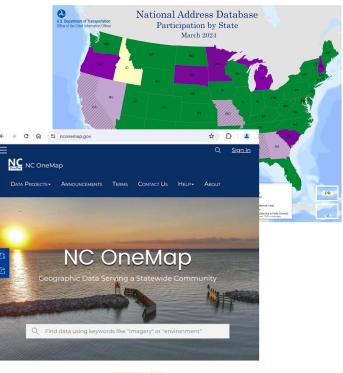
Information Quality | Data Linkage Infrastructure | Data Protection and Privacy Policy | Accessibility | FOIA | Inspector General | No FEAR Act | U.S. Department of Commerce | USA.gov





WHAT CAN NORTH CAROLINA DO NOW? MAINTAIN AND PUBLISH YOUR ADDRESS AND SPATIAL

- Continue to publish your data in the National Address Database (NAD).
- ✓ Ensure your jurisdictions are updating parcel data on the jurisdiction websites, and/or through parcel data integrators.
- \checkmark Ensure online GIS data resources are up to date.







DATA

WHAT CAN NORTH CAROLINA DO NOW?

- ✓ Help answer our questions about your data when we reach out to you for help.
- ✓ Reach out to us with your questions contact us here <u>geo.geography@census.gov.</u>







QUESTIONS?

CONTACT INFORMATON Dan Keefe Daniel.l.keefe@census.gov







THANK YOU!

